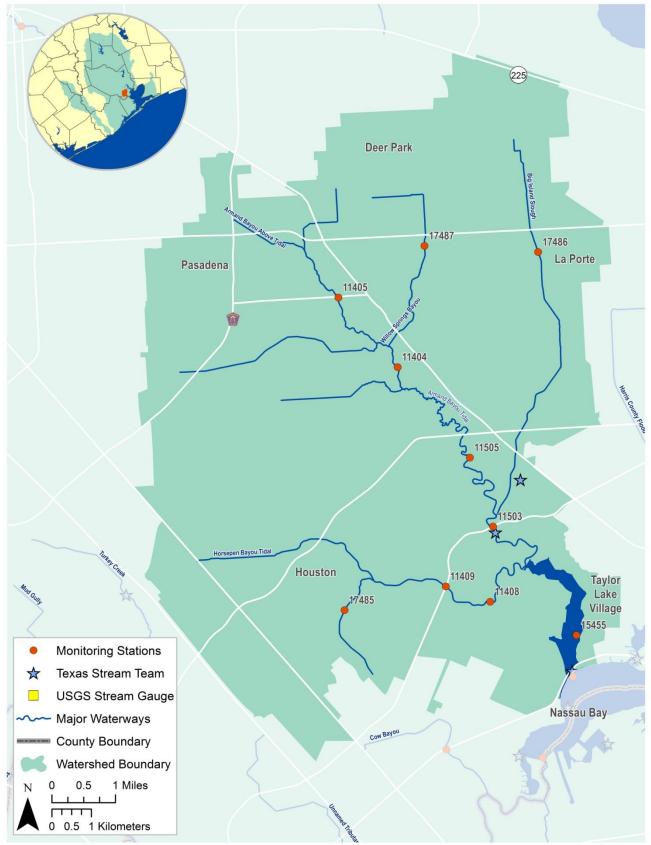
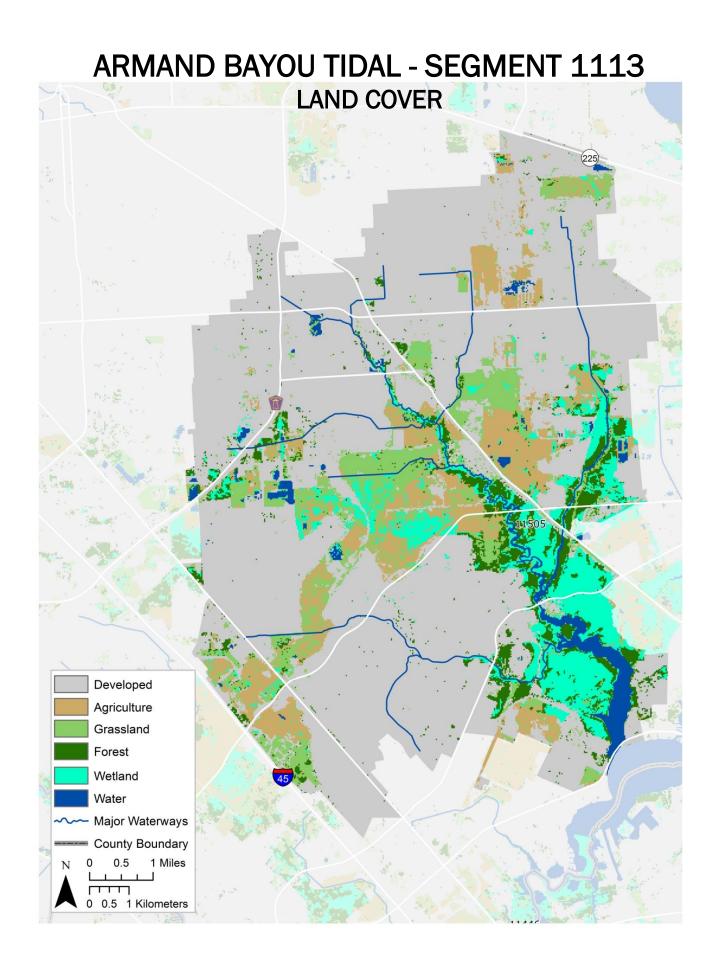
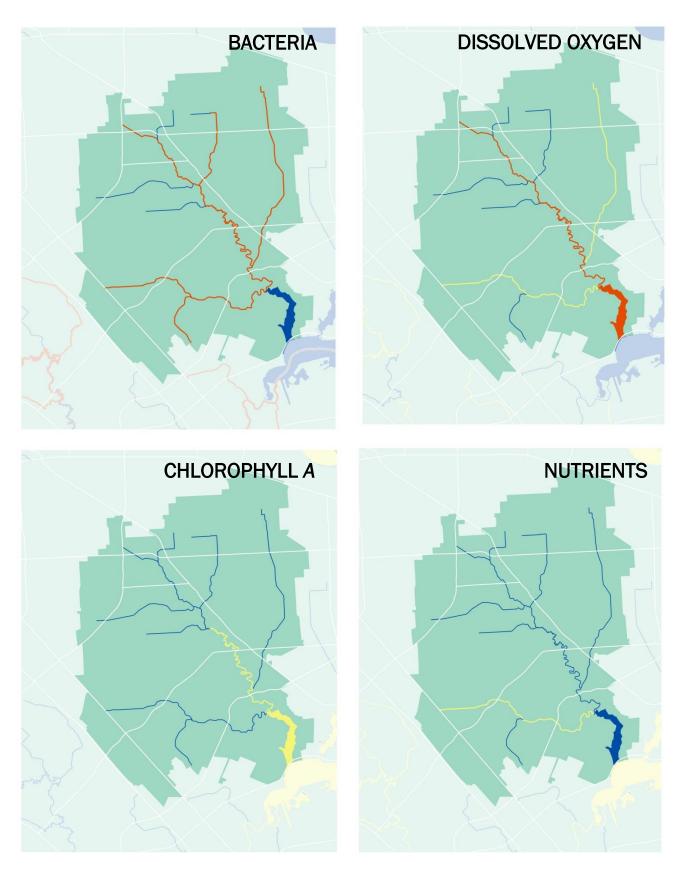
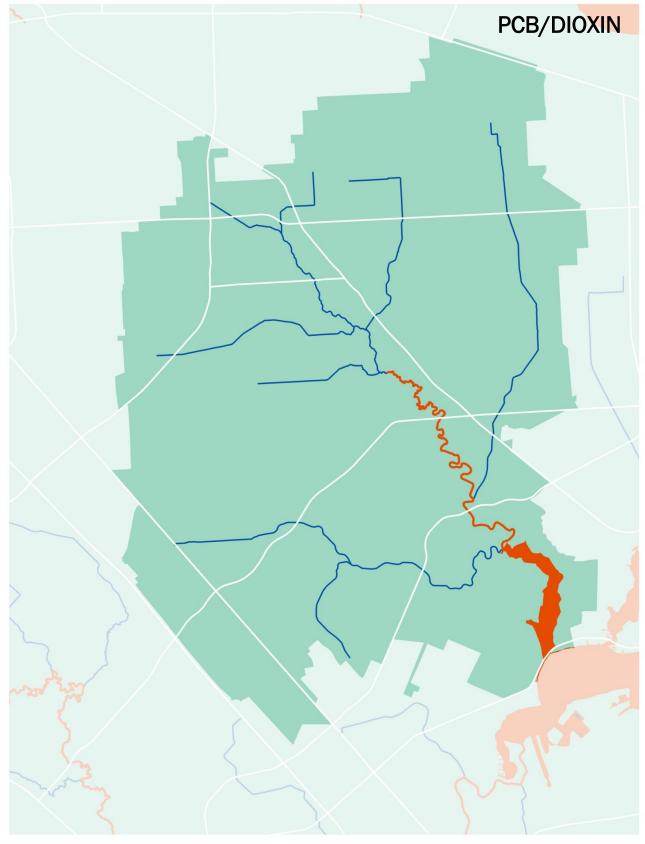
## **ARMAND BAYOU TIDAL - SEGMENT 1113**



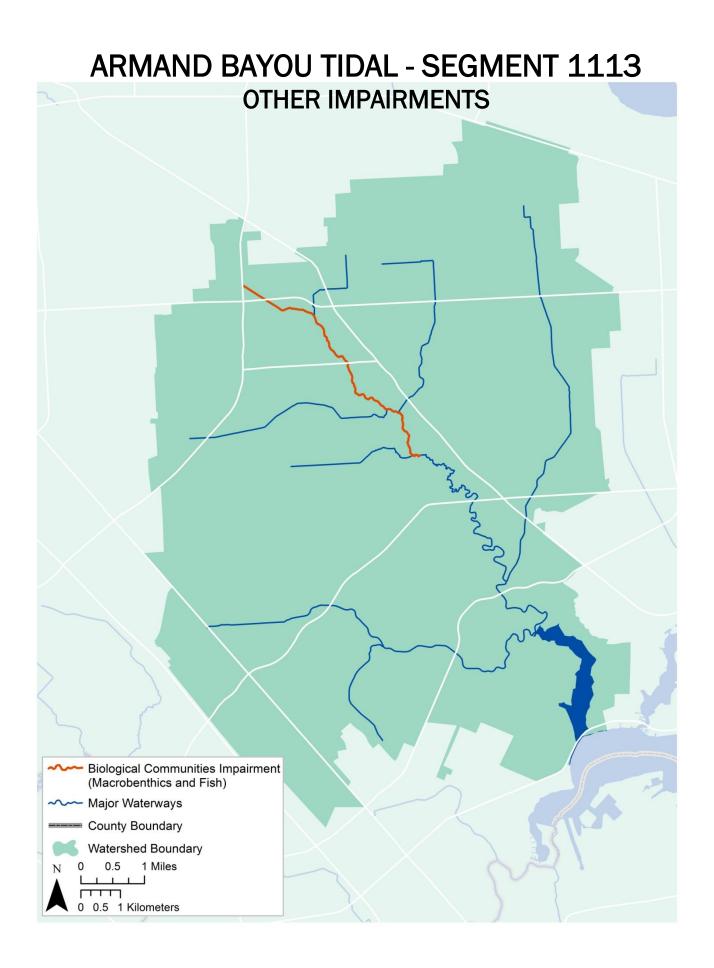




----- Impairment ----- Concern ----- No Impairments or Concerns



Impairment Concern No Impairments or Concerns



Segment Numb	er: <b>1113</b>	Name:		Armand E	Bayou Tic	Jal	
Length:	9 miles	Watershed Area:	59 square miles	Designated Uses:	Primary	y Contact Recreation 1; High A	quatic Life
Number of Acti	ve Monitoring S			Team Monitors:	1	Permitted Outfalls:	5
	ve Monitoring S Segment 1113 (0.5 mi) downs Segment 1113 boundary of Ar Segment 1113 Segment 1113 Horsepen Bay Segment 1113 point 2.8 km ( Segment 1113 to a point 2.4 Segment 1113	tations:103 (Tidal Stream w/ hig stream of Genoa-Red3A (Perennial Stream w3A (Perennial Stream wrmand Bayou Tidal, 0.43B (Tidal Stream w/ hi3C (Perennial Stream w/ hi3D (Tidal Stream w/ hi1.8 mi) upstream to a3E (Tidal Stream w/ hi1.8 mi) upstream to a3E (Tidal Stream w/ hiM (1.5 mi) north of S3F (Perennial Stream w/ hi	Texas Stream h ALU): From the Clea Bluff Road in Pasader w/ high ALU): Armand B km (0.5 mi) downstr gh ALU): Horsepen Ba w/ intermediate ALU): da Road gh ALU): Willow Spring n unnamed tributary gh ALU): Big Island Slo pencer Hwy w/ high ALU): Unname	Team Monitors: r Lake confluence (at N/ a in Harris County (inclu Bayou Above Tidal (unc eam of Genoa-Red Bluf you (unclassified water Unnamed tributary to H gs Bayou (unclassified v bugh (unclassified water	1 ASA Road 1 udes Mud La lassified wat f Road), ups body) — Fro lorsepen Bay vater body) – r body) – Fro Bayou Above	Permitted Outfalls: bridge) in Harris County to a per- ke/Pasadena Lake) ter body) — From the upper sea tream to Beltway 8 in Harris Co m the Armand Bayou confluen you (unclassified water body) - - From the Armand Bayou confluer om the Armand Bayou confluer	5 point 0.8 km gment punty ce to the SH 3 – From the fluence to a
	Segment 1113G (Perennial Stream w/ high ALU): Unnamed Tributary of Armand Bayou Above Tidal (unclassified water body) – From the Armand Bayou Above Tidal confluence upstream to an unnamed tributary 1.4 km (0.86 mi) upstream of Red Bluff Road Segment 1113H (Perennial Stream w/ high ALU): Unnamed Tributary of Armand Bayou Above Tidal (unclassified water body) – From the Armand Bayou Above Tidal to the confluence of an unnamed tributary 3.4 km (2.1 mi) upstream and south of Genoa-Red Road						
	· ·	nial Stream w/ high AL nce upstream to a poi			ou (unclassif	ied water body) – From the Wi	II Springs

Percent of Stream Impaired or of Concern						
Segment ID	PCBs/Dioxin	Bacteria	Dissolved Oxygen	Nutrients	Chlorophyll a	Other
1113	100	48	48	-	100	-
1113A	-	100	100	-	-	100
1113B	-	100	100	100	-	-
1113C	-	100	-	-	-	-
1113D	-	100	-	-	-	-
1113E	-	100	100	-	-	-

Segment 1113					
Standards	Tidal Stream	Perennial Stream	Screening Levels	Tidal Stream	Perennial Stream
Temperature (°C/°F):	35/ 95	35 / 95	Ammonia-N (mg/L):	0.46	0.33
Dissolved Oxygen (24-Hr Average) (mg/L):	4.0	5.0 / 4.0	Nitrate-N (mg/L):	1.10	1.95
Dissolved Oxygen (Absolute Minima) (mg/L):	3.0	3.0	Orthophosphate Phosphorus (mg/L):	0.46	0.37
pH (standard units):	6.5-9.0	6.5-9.0	Total Phosphorus-P (mg/L):	0.66	0.69
Enterococci (MPN/100mL) (grab):	104		Chlorophyll a (µg/L):	21	14.1
Enterococci (MPN/100mL) (geometric mean):	35				
E. coli (MPN/100 mL) (grab):		399			
E. coli (MPN/100 mL) (geometric mean):		126			

FY 2016 Active Monitoring Stations						
Site ID	Site Description	Frequency	Monitoring Entity	Parameter Groups		
11404	Armand Bayou at Genoa-Red Bluff	Nine Times / Year	COH / HHS	Field, Conventional, Bacteria		
11405	Armand Bayou at Fairmont Parkway	Nine Times / Year	COH / HHS	Field, Conventional, Bacteria		
11408	Horsepen Bayou downstream of Middlebrook Dr.	Quarterly	TCEQ	Field, Conventional, Bacteria, Chlorophyll a		
11409	Horsepen Bayou at Bay Area Blvd	Quarterly	TCEQ	Field, Conventional, Bacteria, Chlorophyll a		
11503	Armand Bayou at Bay Area Blvd.	Quarterly	TCEQ	Field, Conventional, Bacteria, Chlorophyll a		
11503	Armand Bayou at Bay Area Blvd.	Nine Times / Year	COH / HHS	Field, Conventional, Bacteria		
11503	Armand Bayou at Bay Area Blvd.	Quarterly	TCEQ	Field, Conventional, Bacteria, Chlorophyll a		
11505	Armand Bayou tidal at Exxon Oil Rd.	Quarterly	TCEQ	Field, Conventional, Bacteria, Chlorophyll a		

15455	Armand Bayou tidal at Clear Lake Park of Fishing	Monthly	HCPHES	Field, Conventional, Bacteria
	Pier in Mud Lake/Pasadena Lake			
17485	Unnamed Trib Horsepen at Penn Hills	Nine Times / Year	COH / HHS	Field, Conventional, Bacteria
17486	Big Island Slough at Hillridge	Nine Times / Year	COH / HHS	Field, Conventional, Bacteria
17487	Willow Spring at Bandridge	Nine Times / Year	COH / HHS	Field, Conventional, Bacteria

Water Quality Issu	Water Quality Issues Summary						
Issue	2014 Assessment I – Impaired C – Of Concern	Possible Causes / Influences / Concerns Voiced by Stakeholders	Possible Solutions / Actions To Be Taken				
Elevated Levels of Indicator Bacteria	1113   1113A   1113B   1113C   1113D   1113E	<ul> <li>Rapid urbanization and increased impervious cover</li> <li>Constructed stormwater controls failing</li> <li>Animal waste from hobby farms</li> <li>Improper or no pet waste disposal</li> <li>Poorly operated or undersized WWTFs</li> <li>WWTF non-compliance, overflows, and collection system by-passes</li> <li>Direct and dry weather discharges</li> <li>Waste haulers illegal discharges/improper disposal</li> <li>Developments with malfunctioning OSSFs</li> </ul>	<ul> <li>Improve compliance and enforcement of existing stormwater quality permits</li> <li>Encourage Water Quality Management Plans or similar projects for agricultural properties</li> <li>Improve construction oversight to minimize TSS discharges to waterways</li> <li>Add water quality features to stormwater systems</li> <li>More public education on pet waste disposal</li> <li>Impose new or stricter bacteria limits than currently designated by TCEQ</li> <li>Increase monitoring requirements for self-reporting</li> <li>Regionalize chronically non-compliant WWTFs</li> <li>Require all systems to develop and implement a utility asset management program and protect against power outages at lift stations</li> <li>More public education regarding OSSF operation and maintenance</li> <li>Ensure proper citing of new or replacement OSSFs</li> </ul>				
Dissolved Oxygen Concentrations	1113   1113A   1113B C 1113E C	<ul> <li>Excessive nutrients and organic matter from agricultural production, and related activities</li> <li>Excessive nutrients and organic matter from WWTF effluent, SSOs, malfunctioning OSSFs, illegal disposal of grease trap waste, and biodegradable solid waste (e.g., grass clippings and pet waste)</li> <li>Vegetative canopy removed</li> </ul>	<ul> <li>Encourage Water Quality Management Plans or similar projects for agricultural properties</li> <li>Improve compliance and enforcement of existing stormwater quality permits</li> <li>More public education regarding disposal of household fats, oils, and grease</li> <li>Improve operation and maintenance of existing WWTF and collection systems</li> <li>Regionalize chronically non-compliant WWTFs</li> </ul>				

Elevated Nutrients	1113B C	<ul> <li>Agricultural runoff from row crops, fallow fields, and animal operations</li> <li>Fertilizer runoff from urbanized properties, such as landscaped areas, residential lawns, and sport fields</li> <li>Nutrient loading from WWTF effluent, sanitary sewer overflows, and malfunctioning OSSFs</li> </ul>	<ul> <li>More public education regarding OSSF operation and maintenance More public education on pet waste disposal</li> <li>Work with drainage districts and agencies to change practices of clear cutting and channelizing waterways to protect from solar heating</li> <li>Conserve or restore trees and habitat along waterways to maintain/create shade to cool water</li> <li>Encourage Water Quality Management Plans or similar projects for agricultural properties</li> <li>Reduce or manage fertilizer runoff from agricultural areas</li> <li>Implement YardWise and Watersmart landscape practices</li> <li>Install and/or conserve riparian buffer areas along all waterways</li> <li>More public education regarding nutrients</li> </ul>
Elevated Chlorophyll a Concentrations	1113 C	<ul> <li>Fertilizer runoff from surrounding watershed promote algal growth in waterways</li> <li>Nutrient loading from WWTF effluent, sanitary sewer overflows, and malfunctioning OSSFs promotes algal growth</li> </ul>	<ul> <li>Monitor phosphorus levels at WWTFs to determine if controls are needed</li> <li>Improve compliance and enforcement of existing stormwater quality permits</li> <li>Improve stormwater controls in new developments</li> <li>More public education regarding nutrients</li> </ul>
Impaired Macrobenthic and Fish Communities	1113A I	<ul> <li>Loss of habitat due to channelization of waterway</li> <li>Erosion from construction sites including roads, and commercial and residential developments</li> <li>Erosion from agricultural properties</li> </ul>	<ul> <li>Work with drainage districts to install/construct habitat that doesn't interfere with water movement</li> <li>Strategically plant vegetation to enhance tree canopy and slow bank erosion to create more habitat</li> </ul>
PCBs/Dioxin in Edible Fish Tissue	1113 I	<ul> <li>Concentrated deposits outside boundaries of the waste pits located adjacent to San Jacinto River and I-10 bridge</li> <li>Unknown industrial or urban sources</li> </ul>	<ul> <li>Remove or contain contamination from locations already identified</li> <li>Encourage additional testing to locate all unknown sources/deposits</li> </ul>

## Segment Discussion:

**Watershed Characteristics:** The majority of this watershed is densely developed and includes portions of the Cities of Houston, La Porte, Deer Park, and Pasadena. In addition to residential and commercial development, there are also a number of large industrial facilities, as well as Ellington Air Field. The main segment is primarily lined with forestlands and wetlands while grasslands and agricultural land uses are common throughout the central portions of the watershed. The Johnson Space Center, University of Houston-Clear Lake, and the Armand Bayou Nature Center are located in the southern reaches. The vast majority of this watershed is served by wastewater treatment facilities (WWTF), although there are a few scattered areas of on-site sewage facilities (OSSF) present as well.

Water Quality Issues: The 2014 Texas Integrated Report (IR) lists two assessment units of the classified water body (segment 1113), and three tributaries (1113B\_01, 1113D\_01, and 1113E\_01) as impaired for contact recreation due to elevated levels of Enterococci. Two unclassified segments (1113A\_01 and 1113C\_01) are also impaired for contact recreation due to elevated levels of *E. coli*. The TCEQ assessment data and H-GAC analyses are summarized below:

	TCEQ Assessment (2005-2012)	HGAC Analysis 2001-2008	HGAC Analysis 2008-2015
Assessment Unit	Geomean (MPN/100 mL) / % Grab Exceedance	Geomean (MPN/100 mL) / % Grab Exceedance	Geomean (MPN/100 mL) / % Grab Exceedance
1113_01	27 / NA	NA / NA	16/ 10.0
1113_02	41/ NA	26 / 20.0	44 / 29.3
1113_03	48 / NA	22 / 20.0	67 / 21.7
1113A_01	345 / NA	254 / 41.4	140 / 21.2
1113B_01	67 / NA	36/ 21.6	109/ 46.4
1113C_01	187/ NA	243 / 32.4	152 / 27.9
1113D_01	709 / NA	881/ 77.5	557 / 51.6
1113E_01	501/ NA	776 / 70.4	261/ 36.2

The 2014 Texas IR also lists AU's 1113\_02, 1113\_03, and 1113A\_01 as impaired for depressed dissolved oxygen (DO). DO grab measurements were below the 24 hour minimum for 50% of measurements for 1113\_02, 100% for 1113\_03, and 50% for 1113A\_01. 1113\_03 and 1113A\_01 are also in non support for 24 hour DO average, and both have a concern for water quality screening levels for dissolved oxygen grab samples.

The assessment unit 1113B\_01 has concerns for nutrient screening criteria for nitrate nitrogen (nitrate) and total phosphorus (TP). According to the TCEQ assessment data, 76% of the nitrate samples exceeded the screening criteria level of 1.10 mg/L and 54% of TP samples were above the screening criterion of 0.66 mg/L.

Additionally, Assessment Unit 1113A\_01 was added to the 2014 IR for impaired fish community and impaired macrobenthic community.

The Texas Department of State Health Services has issued a fish consumption advisory for the assessment units of the classified segment due to concentrations of PCBs and Dioxin in edible fish tissue.

**Special Studies/Projects:** H-GAC has been tasked by the TCEQ to implement a basin-wide approach for addressing bacterial impairments for the San Jacinto-Brazos Coastal Basin which includes Armand Bayou. Development for the basin-wide TMDL began in September of 2015 and will result in a final Basin 11 Summary Report in September of 2016 that will summarize basin characteristics, water quality impairments, potential bacteria sources, and recommendations for bacterial reduction. This segment is also included in the TMDL project, the Galveston Bay System Survey for Dioxin and PCBs.

**Trends:** Regression analysis of water quality data revealed a total of 31 statistically significant parameter trends for the six AUs located in the Armand Bayou Tidal Watershed. The main stem had a total of six statistically significant parameter trends including increasing chloride, nitrate, salinity, specific conductance (SPCond), sulfate, and total dissolved solids (TDS). Four parameter trends were detected for 1113A including decreasing trends for *E. coli* and (TP) and increasing trends for pH and salinity. Regression analysis for 1113B data revealed four increasing trends – enterococci, pH, salinity, and sulfate. Five statistically significant trends were identified for 1113C including decreasing chloride, *E. coli*, and SPCond while pH and sulfate levels are increasing over time. The 1113D AU had six statistically significant trends – increasing chloride, DO, pH, and sulfate and decreasing nitrate and Secchi transparency. Finally, regression analysis for 1113E data revealed six statistically significant trends including decreasing chloride, *E. coli*, SPCond, sulfate, and TP while the only increasing trend detected was for pH.

All segment AUs in the Armand Bayou Tidal watershed are currently listed as impaired for bacteria in the 2014 Texas Integrated Report. Moving seven-year bacteria geometric mean plots show a gradual improvement in bacteria concentrations in five out of the six AUs, including the <u>main stem</u>, and AUs <u>1113A</u>, <u>1113C</u>, <u>1113D</u>, and <u>1113E</u>. Enterococci geomeans for <u>Horsepen Bayou Tidal</u> continue to increase to levels approximately three times above the 35 MPN/100 mL water quality standard. The main stem and all AUs, whether improving or degrading, continue to have geometric mean concentrations that exceed the state water quality standard for indicator bacteria.

Horsepen Bayou Tidal is the only AU in this segment with a nutrient concern listed in the 2014 Integrated Report. Regression analysis of <u>nitrate</u> and <u>TP</u> data for Horsepen Bayou Tidal revealed no statistically significant changes over time; however, the majority of samples collected during the period of record exceed the screening criteria for both parameters.

D0 impairments are present for the main stem and for AU <u>1113A</u>. A D0 concern is present for AUs 1113B and 1113E. No statistically significant D0 trends were detected during the period of record for these AUs. However, D0 concentrations at or below the 3.0 mg/L D0 minimum standard still occurs on an infrequent basis. The main stem is also listed as having a concern for aquatic life use support due to elevated levels of chlorophyll *a*. Although no statistically significant trend was detected, the majority of <u>chlorophyll *a*</u> concentrations for the main segment exceed the 21  $\mu$ g/L screening criteria for tidal streams during the period of record.

Regression analysis of <u>pH</u> data revealed a statistically significant increasing trend for five of the six AUs located in the Armand Bayou Tidal watershed. Reasons for increasing pH may include; 1) detergents and soap-based products from WWTF effluents making water more basic over time, 2) increased tidal influences contributing more dissolved constituents and minerals that impact pH, or, 3) algal photosynthesis removing carbon dioxide in water causing pH concentrations to rise.

## Recommendations

Address concerns found in this segment summary through stakeholder participation.

Continue collecting water quality data to support actions associated with TMDL development or any future watershed protection plan development and possible modeling.

Support the efforts of Texas Agrilife to update the watershed protection plan for this segment.